IN ORDER TO KEEP DOWNLOAD TIMES TO A REASONABLE MINIMUM, LOW RESOLUTION WAS USED IN CREATING THE MAPS. THUS, WHEN ZOOMING INTO THE MAPS LINE WORK WILL BE DISTORTED.

IF NEEDED PLEASE CONTACT THE GROWTH MANAGEMENT GIS ANALYST FOR A HIGHER RESOLUTION MAP.

ALSO NOTE: THE MAPS IN THIS DOCUMENT ARE ONLY UPDATED ONCE A YEAR OR AS NEEDED.

PLEASE VISIT OUR GIS WEB SITE

http://webgis.co.okaloosa.fl.us/website/okaloosagis/disclaimer.htm
WHERE THE INFORMATION IS UPDATED EVERY MONDAY OR
CONTACT THE GM GIS ANALYST AT THE ABOVE EMAIL ADDRESS
OR CALL 850-651-7523.



PLANNING AREA 32569 WEST OKALOOSA

Prepared by Department of Growth Management

DISCLAIMER

The information provided herein is for general planning purposes only. Although the information is updated periodically, Okaloosa County cannot guarantee or warrant that the information is current at any given time. This information should not be used for permitting, investment, or other similar purposes. Information should always be verified as to its accuracy at any given time.

Foreword

Pursuant to Florida Statute (F.S.) Section 163.3191 and Section 163.3177 the Okaloosa County Planning Profiles serve as the available data from professionally accepted sources in support of the Okaloosa County Comprehensive Plan. The Planning Profiles also support the evaluation and appraisal process to determine whether the need exists for the county to amend the comprehensive plan to reflect changes in state requirement.

Methodology used to prepare this profile was to divide the County into a North Okaloosa profile and a South Okaloosa profile. These areas were then further subdivided into "planning areas" based upon U.S. Postal Service zip codes. Demographics were analyzed by using "traffic analysis zones" created by the Okaloosa-Walton Transportation Planning Organization for the 2045 Long Range Transportation Plan Update. The boundaries of the planning areas which are based upon zip code boundaries do not always align exactly with the traffic analysis zones.

When compiling the data and information presented herein the most current data available was used as much as possible. It should be noted that very little original data was generated for this profile. The data and information presented here was obtained from a variety of sources and compiled into one central data source.

Data Sources

- A. GENERAL DEMOGRAPHICS: Bureau of Economic and Business Research (BEBR), Population Density; US Census; Transportation Statistical Data Report, Emerald Coast Regional Council (ECRC), Okaloosa-Walton TPO
- B. LAND USE: Okaloosa County Property Appraiser; Okaloosa County Growth Management GIS,
- C. LAND CHARACTERISTICS: Official Records of Okaloosa County; Okaloosa County Growth Management GIS Prime Farmlands; Soil Survey of Okaloosa County; National Resources Conservation Service (NRCS),
- D. TRANSPORTATION: Florida Department of Transportation District 3 Level of Service Report; Okaloosa County Public Works Traffic Report
- E. UTILITIES: Okaloosa County Public Works Water and Sewer; Destin Water Users; Northwest Florida Water Management District

- F. COMMUNITY FACILITIES: Okaloosa County Growth Management GIS
- G. PUBLIC SCHOOLS: Okaloosa County School District.
- H. CONSERVATION AREAS AND RESOURCES: Okaloosa County Growth Management GIS, 2024; Federal Emergency Management Agency; Florida Natural Areas Inventory
- I. PARKS AND RECREATION: Okaloosa County Parks and Recreation System

DISCLAIMER

THE INFORMATION CONTAINED HEREIN IS INTENDED FOR GENERAL PLANNING PURPOSES ONLY AND MAY BE SUBJECT TO CHANGE. ANY RELIANCE UPON THE DATA PRESENTED HEREIN SHOULD BE INDEPENDENTLY VERIFIED AS TO RELIABILITY AND ACCURACY. OKALOOSA COUNTY SHALL NOT BE LIABLE FOR ANY ERRORS CONTAINED HEREIN OR ANY DAMAGES IN CONNECTION WITH THE USE OF THE INFORMATION CONTAINED HEREIN.

PLANNING AREA 32569

WEST OKALOOSA

Table of Contents

Description	Page
A. General Demographics	2
B. Existing Land Use	5
C. Land Characteristics	9
D. Coastal Area	10
E. Transportation	14
F. Utilities	14
G. Community Facilities	17
H. Public Schools	17
I. Conservation Area & Resources	19
J. Parks & Recreation	19
K. Capital Facilities Needs Assessment	23

List of Tables

Table No.	Description	Page
1	Existing Land Use Acreage	5
2	Future Land Use Acreage	5
3	Subdivision Characteristics	9
4	West County Service Area	14
5	Stephenson Sewage Treatment Plant Average Daily Flows	17
6	Student Population Growth Trends	17
7	Capital Improvement Projects	25
8	Residential Development Potential	34

List of Maps

Map No.	Description	Page
1	Planning Area & Traffic Analysis Zones	1
2	Population Density	3
2A	Aerial Photo	4
3	Existing Land Use	6
4	Future Land Use	7
4A	Zoning Map	8
5	Land Characteristics	11
6	Coastal Planning Area	12
7	Coastal High Hazard Area	13
9	Transportation Map	15
10	Water Systems Map	16
11	Public Schools	18
12	Conservation Areas & Resources	20
13	Parks & Recreation	21
14	Fire Districts	22

List of Appendix

Appendix	Description	
Α	Property Appraisers Use Codes	

PLANNING AREA 32569

TRAFFIC ANALYSIS ZONES

Source: 2045 Long Range Transportation Planning Update Transportation Planning Organization

MAP NO.

LEGEND

Traffic Analysis Zones

670

672





MAP PROJECTION: Lambert Conformal Conic Projection Stateplane: Florida North (0903) NAD 1983(90), NAVD 1988.

PUBLIC RECORD: This map was created by Okaloosa County GIS and is in the public domain pursuant to Chapter 119, Florida Statutes.

DISCLAIMER:
Okaloosa County hereby expressly disclaims any liability for errors or omissions in these maps, indexes or legends.



A. GENERAL DEMOGRAPHICS

A. POPULATION DATA

Population projections were obtained from the *Bureau of Economic & Business Research* (*BEBR*) *Projections of Florida Population by County (Okaloosa), 2025-2050.* Population estimates and 10-year projections for the overall Okaloosa County area and for planning area 32569 (6.32% of total) are as follows.

Okaloosa (Total)	2020	2023	2025	2030	2035
Medium	211,668	219,260	224,900	236,500	245,200
PA 32569 (6.32%)	13,377	13,857	14,214	14,946	15,497

B. HOUSING DATA(# of new residential construction units)

1. Dwellir	ng Units (3253	1)	
Year	2019	2023	% of Change 2019-2023
	69	56	-18.84%

C. GENERAL DESCRIPTION

Planning Area 32569 is located on the western end of South Okaloosa County and includes the unincorporated communities of Florosa and Wynnhaven Beach. This area contains somewhat limited urban services such as retail sales and services, restaurants, shops, etc. but is primarily residential in nature. The planning area is fairly well established with a defined land use pattern and very little vacant land for future development.

D. DATAANALYSIS

These figures indicate the Okaloosa County 2023 total population is estimated to be 219,260, an increase of 23,772 people from 2017. Planning Area 32569 represents 6.32% of the County's total population. These figures indicated a projected population increase in Planning Area 32569 of 357 persons from 2023-2025 (2.57%), 732 persons from 2025-2030 (5.15%), and 551 persons from 2030-2035 (3.69%).

PLANNING AREA 32569

POPULATION DENSITY

Source: 2030 Long Range Transportation Planning Update Transportation Planning Organization

MAP NO.

LEGEND

Population Density

0 to 150 persons

151 to 300 persons

301 to 500 persons

501 to 750 persons

751 to 1000 persons

1001 to 1500 persons

1501 to 2000 persons

2001 to 2500 persons

2501 to 3000 persons 3001 to 4000 persons 2015

2045







MAP PROJECTION: Lambert Conformal Conic Projection Stateplane: Florida North (0903) NAD 1983(90), NAVD 1988.

PUBLIC RECORD: This map was created by Okaloosa County GIS and is in the public domain pursuant to Chapter 119, Florida Statutes.

DISCLAIMER:
Okaloosa County hereby expressly disclaims any liability for errors or omissions in these maps, indexes or legends.





PLANNING AREA 32569

AERIAL PHOTO

Source: Okaloosa County GIS Photo Date Feb 2022

MAP NO. **2A**

LEGEND

STATE HIGHWAY SYSTEM





MAP PROJECTION: Lambert Conformal Conic Projection Stateplane: Florida North (0903) NAD 1983(90), NAVD 1988.

PUBLIC RECORD: This map was created by Okaloosa County GIS and is in the public domain pursuant to Chapter 119, Florida Statutes.

DISCLAIMER:

Okalossa County hereby expressly disclaims any liability for errors or omissions in these maps, indexes or legends.

B. EXISTING LAND USE

1. Existing Land Use Map

Existing land use was determined by using Department of Revenue Property Use Codes as used by the Okaloosa County Property Appraiser for property tax purposes. Each land use was identified and mapped using the County's Geographic Information System. Property Use Codes (PUC) for each existing land use listed are as follows. A complete list of the PUC is provided as Appendix A.

 1. Residential:
 000100 - 000900

 2. Commercial:
 001000 - 003901

 3. Industrial:
 004000 - 004817

 4. Agriculture:
 005000 - 006900

 5. Institutional:
 007000 - 007900

 6. Public:
 008000 - 008900

The existing land use based on the preceding codes is shown on Map 3. Approximate acreage of each land use shown is described in Table 1.

TABLE 1 EXISTING LAND USE		
Land Use	Acres	
Residential	1,494	
Commercial	122	
Industrial	16	
Agriculture	0	
Institutional	17	
Public	79	
Other	104	

2. Future Land Use Map

Acreage figures for the future land use categories within the planning area are shown on Table 2. Comparison between the FLUM and the Official Zoning Map is shown on Maps 4 and 4A.

TABLE 2 FUTURE LAND USE		
Land Use	Acres	
Low Density Residential	870	
Medium Density Residential	394	
High Density Residential	8	
Suburban Residential	14	
Mixed Use	99	
Commercial	56	
Institutional	68	

The acreage totals provided for existing land uses and for future land uses are not derived from the same source and therefore, will not be the same acreage totals. The purpose of Table 1 and Table 2 is to show comparison of the difference between what land uses actually exist today and what the land use may look like in the future.

PLANNING AREA 32569

EXISTING LAND USE

Source: Okaloosa County Geographic Information System & Okaloosa County Property Appraiser

MAP NO.

LEGEND

EXISTING LAND USE

Land Use	Property Use Code
Residential:	000100 - 000900
Commerical:	001000 - 003901
Industrial:	004000 - 004817
Agriculture:	005000 - 006900
Institutional:	007000 - 007900
Public:	008000 - 008900
Other:	009100 - 009960

Land Use	Acres
Residential:	1,494
Commerical:	122
Industrial:	16
Agriculture:	0
Institutional:	17
Public:	79
Other:	104

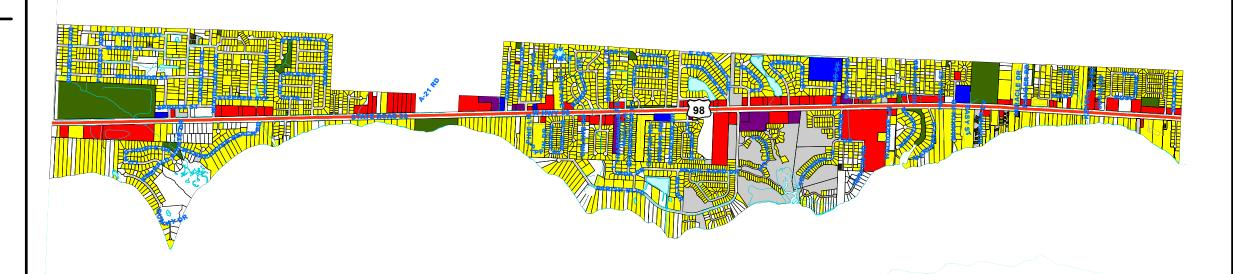


MAP PROJECTION: Lambert Conformal Conic Projection Stateplane: Florida North (0903) NAD 1983(90), NAVD 1988.

PUBLIC RECORD: This map was created by Okaloosa County GIS and is in the public domain pursuant to Chapter 119, Florida Statutes.

DISCLAIMER:
Okaloosa County hereby expressly disclaims any liability for errors or omissions in these maps, indexes or legends.





PLANNING AREA 32569

FUTURE LAND USE

Source: Okaloosa County Geographic Information System

MAP NO.

LEGEND

FUTURE LAND USE

COMMERCIAL

INSTITUTIONAL

LOW DENSITY RESIDENTIAL

MEDIUM DENSITY RESIDENTIAL

MIXED USE

SUBURBAN RESIDENTIAL





MAP PROJECTION: Lambert Conformal Conic Projection Stateplane: Florida North (0903) NAD 1983(90), NAVD 1988.

PUBLIC RECORD: This map was created by Okaloosa County GIS and is in the public domain pursuant to Chapter 119, Florida Statutes.

DISCLAIMER:

Okaloosa County hereby expressly disclaims any liability for errors or omissions in these maps, indexes or legends.



PLANNING AREA 32569

ZONING MAP

Source: Okaloosa County Geographic Information System

MAP NO. **4A**

LEGEND

ZONING

GENERAL COMMERCIAL

MIXED USE

INSTITUTIONAL

RESIDENTIAL - 1

RESIDENTIAL - 2

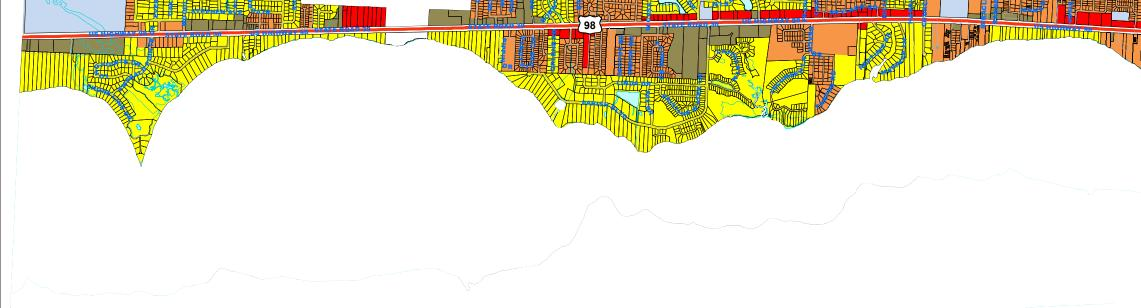
SUBURBAN RESIDENTIAL



MAP PROJECTION: Lambert Conformal Conic Projection Stateplane: Florida North (0903) NAD 1983(90), NAVD 1988.

PUBLIC RECORD: This map was created by Okaloosa County GIS and is in the public domain pursuant to Chapter 119, Florida Statutes.

DISCLAIMER: Okalossa County hereby expressly disclaims any liability for errors or omissions in these maps, indexes or legends.





PLANNING AREA 32569

C. LAND CHARACTERISTICS

1. Vacant Land

The term "vacant land" means land that has not been improved or otherwise developed with structures or buildings. Vacant land within the planning area is shown on Map 5. The areas shown include lands listed on the Property Use Code as 000000 - 000080 (vacant) and 009900 (no-ag acreage).

2. Subdivided Lands

The term "subdivided lands" means properties that have been subdivided from a larger parcel or tract of land by the landowner for purposes of conveyance to another owner when such subdivided property is then subject to a separate and distinct legal description. These do not include original government lots, "lot splits", or "minor divisions of land".

a. Recorded Plats

A recorded plat shows subdivided lands represented as a plat and recorded in the Official Records of Okaloosa County. Recorded plats are shown on Map 8 and described in Table 3.

b. Unrecorded Subdivisions

An unrecorded subdivision is the subdivision of land into smaller lots or parcels which has not been recorded in the Official Records of Okaloosa County. There are no unrecorded subdivisions within the planning area.

TABLE 3 RECORDED PLATS		
NAME	YEAR PLATTED	
Shangrila Casa Loma Casa Loma 1 st Addition Wynnhaven Beach Estates	1957 1960 1962 1968	

TABLE 3 RECORDED PLATS

NAME	YEAR PLATTED	
Wynnhaven Beach Estates 1 st Addition	1970	
Chateau Pres De La Mar	1975	
Southwind	1977	
Southwind 1 st Addition	1978	
Mariners Cove	1979	
Timberlake Estates	1980	
Cimarron Estates	1981	
Timberlake Estates 1 st Addition	1982	
La Mar West (Townhomes)	1983	
Pine Haven `	1984	
Quail Run	1984	
Soigne (Townhomes)	1984	
Wynnhaven Beach (Patio Homes)	1984	
Brooks Place	1985	
Wynnhaven Beach Patio Homes 1 st Addition	1985	
Emerald Pointe I	1986	
Parish Pines	1986	
Seashore Village (Townhomes)	1986	
Woodland Park Estates	1986	
Colina Del Oro	1987	
Cool Waters	1987	
La Mar West II	1987	
Marker 68	1987	
Petite Chateau	1987	
La Mar West II	1987	
Marker 68	1987	
Emerald Pointe II	1988	
Emerald Pointe III	1988	
Wynnhaven Beach Patio Homes 2 nd Addition	1988	
Roxbury Manor	1989	
Sandy Pointe	1989	
Brookwood	1990	
Falcon Estates Phase I	1990	
Seashore Villa (Townhomes)	1990	
Bristol Park	1992	
Falcon Estates Phase II	1992	
Falcon Estates Phase III	1992	
Forest Cove	1992	

NAME

PLANNING AREA 32569

TABLE 3 RECORDED PLATS

YEAR PLATTED

Forest Cove 1 st Addition	1992
Marker 68 Office Park	1992
Sandy Ridge Estates	1992
Atwater	1993
Emerald Pointe IV	1993
Hillcrest	1993
Magnolia Shores	1993
Omni Oaks	1993
Springate	1993
Waterloo Estates	1993
Bridgewater	1994
Falcon Estates V	1994
Magnolia Shores 1 st Addition	1994
Rush Park West	1994
Victoria Park	1994
Colina Del Oro II	1995
Colina Del Oro III	1995
Falcon Estates IV	1995
Haven (Townhomes)	1995
Keystone (Townhomes)	1997
Sparkling Waters	1998
Waterford Estates	1998
Cobia Bay South	2002
Marsh Harbor	2002
Flamenco Properties	2003
Wild Pines	2003
Solimar	2005

Source: Okaloosa County GIS

Okaloosa County Property Appraiser

D. <u>COASTAL AREA</u>

1. Coastal Planning Area (CPA)

The Coastal Planning Area (CPA) is defined as all occurrences of oceanic or estuarine waters and those land areas which lie within the hurricane vulnerability zone. The coastal planning area is shown on Map 6.

2. Coastal High Hazard Area (CHHA)

The Coastal High Hazard Area (CHHA) is defined as the evacuation zone for a Category 1 hurricane. The CHHA within the planning area is shown on Map 7.

3. National Flood Insurance Program (NFIP) & Flood Insurance Rate Map's (FIRM)

Federal Emergency Management Agency Flood Insurance Rate Map (FIRM) A and V flood zones are shown on Map 11.

PLANNING AREA 32569

LAND CHARACTERISTICS

Source: Okaloosa County Geographic Information System & Okaloosa County Property Appraiser

MAP NO.

LEGEND

VACANT LANDS (Undeveloped)

Vacant (PUC 000000 - 000080)

No AG Acreage (PUC 009900)

CONSERVATION LANDS

Wetlands - Marsh



MAP PROJECTION: Lambert Conformal Conic Projection Stateplane: Florida North (0903) NAD 1983(90), NAVD 1988.

PUBLIC RECORD: This map was created by Okaloosa County GIS and is in the public domain pursuant to Chapter 119, Florida Statutes.

DISCLAIMER:

Okaloosa County hereby expressly disclaims any liability for errors or omissions in these maps, indexes or legends.



PLANNING AREA 32569

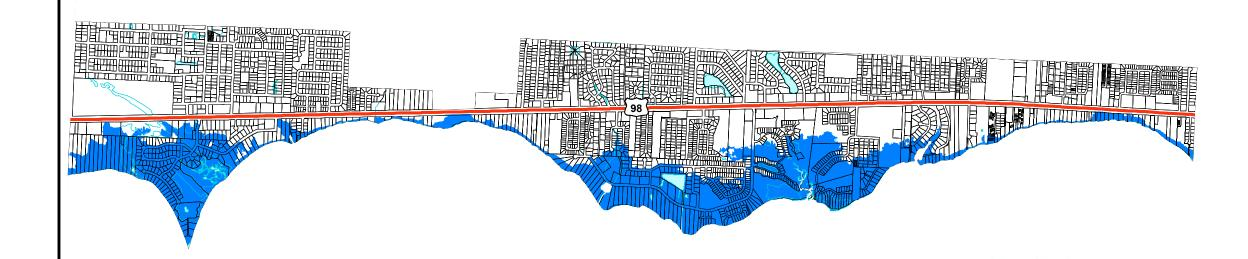
COASTAL PLANNING AREA

Source: Okaloosa County Geographic Information System & Okaloosa
County Property Appraiser

MAP NO.

LEGEND

Coastal Planning Area





MAP PROJECTION: Lambert Conformal Conic Projection Stateplane: Florida North (0903) NAD 1983(90), NAVD 1988.

PUBLIC RECORD: This map was created by Okaloosa County GIS and is in the public domain pursuant to Chapter 119, Florida Statutes.

DISCLAIMER:
Okaloosa County hereby expressly disclaims any liability for errors or omissions in these maps, indexes or legends.



PLANNING AREA 32569

COASTAL HIGH HAZARD AREA MAP NO.

Source: Okaloosa County Geographic Information System & Okaloosa County Property Appraiser

LEGEND

Coastal High Hazard Area



MAP PROJECTION: Lambert Conformal Conic Projection Stateplane: Florida North (0903) NAD 1983(90), NAVD 1988.

PUBLIC RECORD: This map was created by Okaloosa County GIS and is in the public domain pursuant to Chapter 119, Florida Statutes.

DISCLAIMER:

Okalossa County hereby expressly disclaims any liability for errors or omissions in these maps, indexes or legends.



PLANNING AREA 32569

WEST OKALOOSA

E. TRANSPORTATION

Transportation facilities in the planning area are limited to state, county, and local roads and highways as well as one private airstrip. As specified by statute, roads and highways within the County as classified as "State Highway System" (SHS) (s. 335.01, F.S.) or "County Road System" (CRS) (s. 334.03, F.S.). These roadways are shown on Map 9.

1. State Highway System (SHS)

State Highways within the planning area include US Highway 98. General characteristics of this roadway were derived from the Florida Department of Transportation (FDOT) 2023 Annual Average Daily Traffic (AADT) Report. Operation and maintenance responsibility for the SHS lies with the Florida Department of Transportation (FDOT).

a. US Highway 98 (Miracle Strip Parkway)

No. of lanes: 4 Functional Class: Principal Arterial Facility Type: Divided LOS Area: Urbanized FDOT LOS: D County LOS: E

FDOT Station 0167 .3 miles east of Santa Rosa County line

% of change AADT

2017 AADT: 38.839 LOS C

2023 AADT: 39,431 LOS C

1.52.0%

2. County Road System (CRS)

The County Road System within the planning area is comprised of "un-numbered" county roads, and local streets. Operation and maintenance responsibility for the CRS lies with Okaloosa County.

a. Numbered County Roads

There are no numbered county roads within the planning area.

b. Local Streets

Except for US Highway 98 the majority of the roads within the planning area are considered local streets.

F. UTILITIES

For purpose of this report "utilities" are considered to be those infrastructure services that are essential for development. These include drinking water, sanitary sewer, solid waste disposal, and electric power.

1. Drinking Water

Drinking water within the planning area is provided by Okaloosa County Water and Sewer (OCWS). The OCWS service area and distribution area is shown on Map 10 and described in Table 4.

				COUNTY	TABLE 4 WEST SERV	ICE ARE	ĒΑ		
Design Capacity (MGD) (2017)	ADR	MMR	No. of Connections	Avg. Mthly Consumption (1/23 to 12/23)	Consumption per Connection (gpd)	Gross Wa 2025	ater Den 2030	nand Projections 2035	% of change 2017-2035
2.376	**	**	3,690	507,915 gpd	138	0.55	0.58	0.61	26%

2. Sanitary Sewer

Central sewage collection and treatment is provided by Okaloosa County Water and Sewer (OCWS) within the planning area. Sewage treatment is provided by the Stephenson Treatment Facility which has treatment capacity of 1.0 million gallons per day (mgd). Average daily flows are shown in Table 5.

PLANNING AREA 32569

TRANSPORTATION MAP

Source: Florida Department of Transportation

MAP NO.

LEGEND





✓ Numbered County Roads

Un-Numbered Major County Roads

0167 FDOT Traffic Counting Stations





MAP PROJECTION: Lambert Conformal Conic Projection Stateplane: Florida North (0903) NAD 1983(90), NAVD 1988.

PUBLIC RECORD: This map was created by Okaloosa County GIS and is in the public domain pursuant to Chapter 119, Florida Statutes.

DISCLAIMER:

Okaloosa County hereby expressly disclaims any liability for errors or omissions in these maps, indexes or legends.



PLANNING AREA 32569

WATER SYSTEMS MAP

Source: Okaloosa County Water Supply Plan Update

MAP NO. 10

LEGEND

OKALOOSA COUNTY WATER SYSTEM



WATER WELL AND ELEVATED TANK



MAP PROJECTION: Lambert Conformal Conic Projection Stateplane: Florida North (0903) NAD 1983(90), NAVD 1988.

PUBLIC RECORD: This map was created by Okaloosa County GIS and is in the public domain pursuant to Chapter 119, Florida Statutes.

Okaloosa County hereby expressly disclaims any liability for errors or omissions in these maps, indexes or legends.



TABLE 5 STEPHENSON SEWAGE TREATMENT PLANT **AVERAGE DAILY FLOWS (mgd)** JAN FEB MARCH APRIL MAY JUNE JULY AUG SEPT OCT NOV DEC Year 2021 0.56 0.58 0.57 0.65 0.67 0.66 0.73 0.70 0.81 0.84 0.57 0.51 0.56 0.53 0.53 0.57 0.56 0.58 0.63 0.69 0.72 0.64 2022 0.60 0.63 2023 0.62 0.63 0.64 0.63 0.63 0.63 0.62 0.61 0.59 0.58 0.57 0.56 Source: Okaloosa County Water & Sewer, 2024

3. Solid Waste

Solid waste collection within the planning area is provided by private haulers. The County does not operate any Class I landfills anywhere in Okaloosa County.

4. Electric Power

Electric power is provided by Florida Power & Light. (FPL)

G. COMMUNITY FACILITIES

Community facilities include fire stations, community centers, post offices, museums, hospitals, sheriff/EMS substations, and other similar facilities. The only community facility within the planning area is the Florosa Volunteer Fire Station # 5.

H. PUBLIC SCHOOLS

Public schools are educational facilities under the administration of the Okaloosa County School District. The only public school within the planning area is Florosa Elementary and is shown on Map 11. Growth trends are shown in Table 6.

		STUDENT		TABLE 6 ATION GRO	WTH TR	RENDS		
School	<u>2015</u>	% Change	2020	% Change	<u>2024</u>	% change	<u>2025</u>	Max. <u>Capacity</u>
Florosa Elementary	591	-1.18	584	-8.90	532	1.50	540	679
Source: Okaloosa County	School Di	strict, 2024						

PLANNING AREA 32569

PUBLIC SCHOOLS

Source: Okaloosa County School District

MAP NO. 11

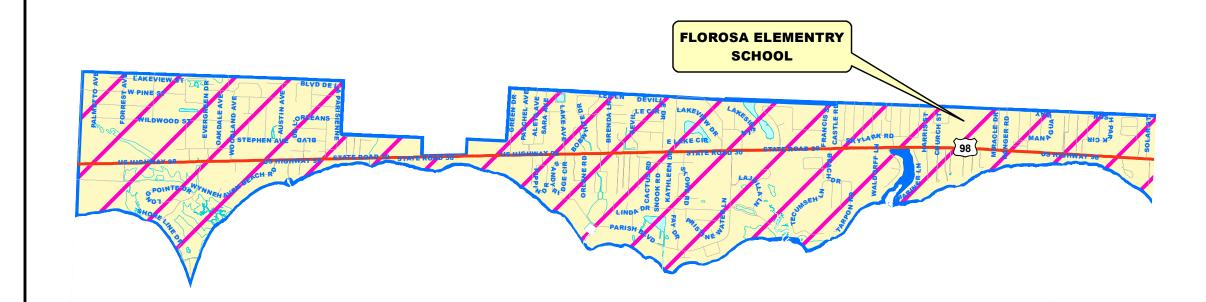
LEGEND

SCHOOL NAME

Fort Walton Beach High School



Florosa Elementary School





MAP PROJECTION: Lambert Conformal Conic Projection Stateplane: Florida North (0903) NAD 1983(90), NAVD 1988.

PUBLIC RECORD:
This map was created by Okaloosa County GIS and is in the public domain pursuant to Chapter 119, Florida Statutes.

DISCLAIMER:
Okaloosa County hereby expressly disclaims any liability for errors or omissions in these maps, indexes or legends.



PLANNING AREA 32569

WEST OKALOOSA

I. CONSERVATION AREAS AND RESOURCES

Conservation areas and resources identified within the planning area include the following.

- 1. Archeological and historic sites.
- 2. Public water supplies and facilities.
- 3. Flood zones and floodways.
- 4. Jurisdictional wetlands.
- 5. Creeks and streams.
- 6. Identified habitat areas of threatened or endangered species.
- 7. Beaches and shorelines.
- 8. Water Resource Caution Area.

Each of these is described in further detail as follows.

1. Archeological and Historic Sites

There are numerous archeological and historic sites located within the planning area. Locations of these sites are not shown on a map so as to prevent looting or vandalism.

2. Public water supplies

Public water supply is provided by Okaloosa County Water and Sewer (OCWS) Service as shown on Map 10.

3. Flood zones

Flood zones and are shown on Map 12.

4. Wetlands

Generalized locations of wetland areas is shown on Map 12. Actual jurisdictional wetland determinations have not been established for most of the areas shown.

5. Creeks and Streams

Creeks and streams are shown on Map 12.

6. Habitat areas

Known habitat areas for threatened and endangered species are shown on Map 12.

7. Beaches and Shorelines

Santa Rosa Island is not included within zip code 32569 therefore there are no beaches per se within the planning area. The planning area does include the northern shoreline of Santa Rosa Sound as shown on map 12.

8. Water Resource Caution Area

The coastal area of Okaloosa County including the planning area has been designated as a Water Resource Caution Area (WRCA) by the Northwest Florida Water Management District. The WRCA designation subjects all non-exempt water withdrawals from the Floridan Aquifer to more rigorous scrutiny to ensure that any proposed withdrawals don't result in unacceptable impact upon the groundwater resource. As the water provider the county has increased water use reporting requirements, must implement water conservation measures, and must improve water use efficiencies. The county is also required to perform an evaluation of the technical, environmental, and economic feasibility of providing reclaimed water for reuse. Use of the Floridan Aquifer for non-potable purposes is prohibited within the WRCA.

J. PARKS AND RECREATION

Parks and recreation facilities within the planning area are shown on Map 13.

These include the following:

County Neighborhood Parks

1. Colonel Bud Day Park

County Undeveloped Neighborhood Parks

- 1. Chateau Pre De Le Mer
- 2. Wynnhaven Beach Estates Park

PLANNING AREA 32569

CONSERVATION AREAS AND RESOURCES

Sources: Florida DEP Natural Areas Inventory, Federal Emergency Management Agency, Okaloosa County Geographic Information System

MAP NO. **12**

LEGEND



WETLANDS

RIVER SYSTEMS HABITAT AREAS





PUBLIC RECORD: This map was created by Okaloosa County GIS and is in the public domain pursuant o Chapter 119, Florida Statutes.

DISCLAIMER:
Okaloosa County hereby expressly disclaims any liability for errors or omissions in these maps, indexes or legends.

PLANNING AREA 32569

PARKS AND RECREATION

Source: Okaloosa County Parks & Recreation Master Plan

MAP NO. 13

LEGEND

- 1. Colonel Bud Day Park County Neighborhood Park
- 2. Chateau Pre De Le Mer County Undeveloped Neighborhood Park
- 3. Wynnhaven Beach Estates Park County Undeveloped Neighborhood Park





MAP PROJECTION: Lambert Conformal Conic Projection Stateplane: Florida North (0903) NAD 1983(90), NAVD 1988.

PUBLIC RECORD: This map was created by Okaloosa County GIS and is in the public domain pursuant to Chapter 119, Florida Statutes.

DISCLAIMER:
Okaloosa County hereby expressly disclaims any liability for errors or omissions in these maps, indexes or legends.



PLANNING AREA 32569

FIRE DISTRICTS

Source: Okaloosa County Supervisor of Elections

MAP NO. 14

LEGEND

FIRE DISTRICT

1. Florosa

2. Eglin AFB





MAP PROJECTION: Lambert Conformal Conic Projection Stateplane: Florida North (0903) NAD 1983(90), NAVD 1988.

PUBLIC RECORD: This map was created by Okaloosa County GIS and is in the public domain pursuant to Chapter 119, Florida Statutes.

DISCLAIMER: Okalossa County hereby expressly disclaims any liability for errors or omissions in these maps, indexes or legends.



PLANNING AREA 32569

WEST OKALOOSA

J. CAPITAL FACILITIES NEEDS ASSESSMENT

INTRODUCTION

Section 163.3177(2), <u>Florida Statutes</u> (3)(a) The comprehensive plan shall contain a capital improvements element designed to consider the need for and the location of public facilities in order to encourage the efficient use of such facilities and set forth:

- 1. A component that outlines principles for construction, extension, or increase in capacity of public facilities, as well as a component that outlines principles for correcting existing public facility deficiencies, which are necessary to implement the comprehensive plan. The components shall cover at least a 5-year period.
- 2. Estimated public facility costs, including a delineation of when facilities will be needed, the general location of the facilities, and projected revenue sources to fund the facilities.
- 3. Standards to ensure the availability of public facilities and the adequacy of those facilities to meet established acceptable levels of service.
- 4. A schedule of capital improvements which includes any publicly funded projects of federal, state, or local government, and which may include privately funded projects for which the local government has no fiscal responsibility. Projects necessary to ensure that any adopted level-of-service standards are achieved and maintained for the 5-year period must be identified as either funded or unfunded and given a level of priority for funding.

The purpose of this report is to identify those capital improvements needed to achieve and maintain level-of-service standards based upon the land use patterns created by the Comprehensive Plan Future Land Use Map (FLUM), identify funding sources needed to finance the schedule of capital improvements over a 5-year period, and provide recommendations toward maintaining sustainable public facilities and services for a 10-year period, from 2025-2035.

With the 2011 legislative changes, Florida's local governments are no longer required to submit the annual update of the Five-Year Capital Improvements Schedule to the Department for review. However, the Capital Improvements Element remains a required critical component of the local government's comprehensive plan. The schedule must be reviewed annually by the local government to reflect the timing, location and funding of capital projects to achieve and maintain adopted level of service standards for public facilities that are necessary to implement the comprehensive plan. The update to the schedule may be accomplished by ordinance and will not be considered an amendment to the comprehensive plan. The following provides guidance for local governments as they review and update the Capital Improvements Element.

SUMMARY OF LEGISLATIVE CHANGES (2011)

The revisions to Chapter 163, Florida Statutes, removed the requirement that the annual update to the Five-Year Schedule of Capital Improvements (schedule) be adopted and transmitted as a comprehensive plan amendment to the state land planning agency (now the Department of Commerce) for review by December 1 of every year.

The requirement for the adoption of the Capital Improvements Element as one component of the local comprehensive plan remains unchanged [163.3177(3) (a), Florida Statutes]. Pursuant to Section 163.3177(3) (b), Florida Statutes, local governments are still required to undertake an annual review of the Capital Improvements Element to update the Five-Year Capital Improvement Schedule.

The annual update to the schedule may now be accomplished by ordinance and not as an amendment to the comprehensive plan. [163.3177(3) (b), Florida Statutes]. The update to the Capital Improvements Element policy referencing the facility work plan adopted by the local school board may also be adopted by reference and is not subject to state review. However, note that other amendments to the Capital Improvements Element outside of the 5-year schedule (such as policy changes, level of service standard changes, etc.,) are still subject to the regular expedited amendment review processes.

The requirement that the schedule demonstrate financial feasibility has been removed. However, the necessary capital projects must still be listed in the schedule, projected revenue resources identified, and the project listed as "funded" or "unfunded" and assigned with a level of priority for funding. [163.3177(3) (a) 4, Florida Statutes.

Section 163.3164(7), Florida Statutes, "definitions" – establishes the definition of "capital improvement". Note that the definition states that capital improvements are to be physical assets, excluding items like operation and maintenance services and studies. There is no requirement to include these types of non-physical asset expenditures in the Schedule of Capital Improvements.

Section 163.3177(3) (a), Florida Statutes, explains the purpose and the requirements of the Capital Improvements Element: "to consider the need for and location of public facilities...to encourage the efficient use of such facilities." These provisions require that the capital improvement projects, which are necessary to ensure that adopted level of service standards for public facilities will be achieved and maintained for the five-year period, will be adopted into the Schedule of Capital Improvements.

Section 163.3180, Florida Statutes, Concurrency, establishes that sanitary sewer, solid waste, drainage and potable water are the only public facilities subject to statewide concurrency requirements. Based upon the recent statutory changes, application of concurrency requirements are now optional for parks and recreation, public schools and transportation.

PLANNING AREA 32569

WEST OKALOOSA

METHODOLOGY

Planning Districts and Areas

In order to determine capital improvements needs, the county was divided into planning districts and planning areas. The planning districts are the North Okaloosa District for the area north of Eglin Reservation and the South Okaloosa District for the area south of Eglin Reservation. The planning districts were subdivided into planning areas using U.S. Postal Service zip codes as the basis for creating each Planning Area Capital improvements needs assessments were then developed for each planning area. To the extent possible, data within city limits were excluded from the planning areas so as to provide a more accurate representation of the unincorporated county.

Needs Assessment

Capital improvements needs assessments were based upon achieving and maintaining adopted level-of-service (LOS) standards. Identification of needed capital improvements for each planning area was determined using the following parameters: 1) capital projects already included in the 5-year schedule of capital improvements; 2) anticipated population growth based on population projections; 3) development potential based on availability of developable land; 4) development potential based upon the land use pattern shown on the FLUM, and; 5) physical, environmental, or other constraints to development. Each of these parameters was then applied to public facilities for which LOS standards have been adopted within the various planning areas.

The general theory is that growth and development will be dictated by the types and distribution of the various land use categories shown on the FLUM. These FLUM land use categories will then dictate the type, extent, location, and density of growth that can reasonably be expected during a particular planning timeframe.

For example, within a Low Density Residential (LDR) FLUM category a maximum residential density of 5 dwelling units per acre is allowed. By applying persons per household estimates to the maximum dwelling units allowed in the LDR category the population density of a particular area can be estimated. Once the number of persons in a particular area has been determined that number can be used to determine the need for public facilities such as average daily water/sewer per household, vehicle trips per household, parks and recreation facilities, etc. This needs estimate is then compared to the adopted LOS standards to identify capital improvements needs.

General Description

Planning Area 32569 is located on the western end of South Okaloosa County and includes the unincorporated communities of Florosa and Wynnhaven Beach. This area contains somewhat limited urban services such as retail sales and services, restaurants, shops, etc. but is primarily residential in nature. The planning area is fairly well established with a defined land use pattern and very little vacant land for future development.

Needs Assessment Parameters

1. Anticipated Population Growth.

Population projections were obtained from the *Bureau of Economic & Business Research (BEBR) Projections of Florida Population by County (Okaloosa), 2025-2050.* Population estimates and 10-year projections for the overall Okaloosa County area and for planning area 32569 (6.32% of total) are as follows.

Okaloosa (Total)	2020	2023	2025	2030	2035
Medium	211,668	219,260	224,900	236,500	245,200
PA 32569 (6.32%)	13,377	13,857	14,214	14,946	15,497

These figures indicate the Okaloosa County 2023 total population is estimated to be 219,260, an increase of 23,772 people from 2017. Planning Area 32569 represents 6.32% of the County's total population. These figures indicated a projected population increase in Planning Area 32569 of 357 persons from 2023-2025 (2.57%), 732 persons from 2025-2030 (5.15%), and 551 persons from 2030-2035 (3.69%).

2. Development Potential Based on Availability of Developable Land.

Based on GIS analysis of Property Appraiser's records there are 200 acres of land classified as "vacant". General developable land characteristics are shown on Maps 5 and 8.

4. Development Potential Based on Land Uses Shown on the FLUM.

Development potential for each land use category based upon maximum allowable dwelling units per acre is shown on Table 10. The numbers shown represent gross acres per category used to determine maximum number of units, less 30% to allow for infrastructure, environmental constraints, market conditions, etc. Potential population was determined by applying average person per household (2.7) to the number of dwelling units for each FLUM category.

CAPITAL IMPROVEMENT PROJECTS

Table 6 Capital Improvement Projects Five Year Schedule and Ten-Year Planning Period

(Section 163.3177(3)(a), FS)

Table 2.13.1 is a five-year schedule is a listing of those capital improvement projects within Okaloosa County Water & Sewer (OCWS) and Public Works (OCPW) that address regulatory compliance, aging infrastructure, resiliency, and expansion. The schedule identifies the need for and location of public facilities in order to program the efficient use of projected revenue sources to fund the facilities improvements over the ten-year planning period.

OCWS OPERATING PROJECTS								
Name of Project	Funding Source	General Location & Description	FY2025	FY2026	FY2027	FY2028	FY2029	FY2030- FY2034
Building Physical Environment	ocws	admin building remodeling	85,000	60,000	60,000	60,000	60,000	300,000

OCWS WATER PROJECTS								
Name of Project	Funding Source	General Location & Description	FY2025	FY2026	FY2027	FY2028	FY2029	FY2030- FY2034
		replace aging water mains throughout the						
Water - New Lines	OCWS	county	700,000	800,000	550,000	550,000	800,000	4,000,000

OKALOOSA COUNTY

CAPITAL IMPROVEMENT PROJECTS

OCWS WATER PROJECTS								
Name of Project	Funding Source	General Location & Description	FY2025	FY2026	FY2027	FY2028	FY2029	FY2030- FY2034
Future Water Supply	OCWS	easement/land acquisition & planning for future water supply	25,000	25,000	25,000	25,000	25,000	125,000
State/County Relocation Projects (Water)	ocws	water infrastructure relocations related to State & County roadway projects	380,000	2,000,000	200,000	200,000	200,000	1,000,000
Existing Tanks	OCWS	rehabilitation of storage tanks	859,000	2,427,000	2,313,750	1,048,750	1,997,500	2,972,750
Existing Wells	ocws	rehabilitation of and improvements to public water supply wells	600,000	600,000	600,000	600,000	600,000	3,000,000
SCADA Replacements/ Upgrades (Water)	ocws	SCADA improvements and/or communication upgrades at water sites	100,000	100,000	150,000	150,000	150,000	750,000
Florosa Water Tank	OCWS / SRF Loan	new storage tank in Florosa	2,700,000					
Shoal River Ranch Well	OCWS / SRF Loan	new public water supply well west in unincorporated Crestview	3,000,000					
Longwood Area Transmission Main	OCWS	second connection to Longwood / Poquito area	200,000	1,200,000				
Antioch Well Replacement	OCWS / SRF Loan	on-site well replacement in unincorporated Crestview	300,000	3,000,000				
West 98 Collector Rd & Utility Corridor	OCWS / SRF Loan	new water main for transmission, distribution, and redundancy in Florosa	400,000		8,300,000		1	

OKALOOSA COUNTY

CAPITAL IMPROVEMENT PROJECTS

OCWS WATER PROJECTS								
Name of Project	Funding Source	General Location & Description	FY2025	FY2026	FY2027	FY2028	FY2029	FY2030- FY2034
		off-site well replacement in unincorporated						
Office Well Replacement	OCWS / SRF Loan	Fort Walton Bch			300,000	3,000,000		
		an site well replacement in unincorporated						
Northgate Well Replacement	OCWS / SRF Loan	on-site well replacement in unincorporated Fort Walton Bch			300,000	3,000,000		
Shoal River Ranch Tank	ocws	new storage tank in unincorporated Crestview				300,000	3,200,000	
Estimated ongoing capital needs								
water	ocws	future needs	0	0	0	0	2,500,000	16,265,875

OCWS WASTEWATER PROJECTS								
Name of Project	Funding Source	General Location & Description	FY2025	FY2026	FY2027	FY2028	FY2029	FY2030- FY2034
		rehab/improvements at sewer plant near Bob						
Jerry D. Mitchem WRF Upgrades	ocws	Sikes Airport	200,000	200,000	50,000	50,000	50,000	250,000
Russell Stephenson WRF Upgrades	ocws	rehab/improvements at sewer plant in Florosa	25,000	25,000	25,000	25,000	25,000	250,000
		rehab/improvements at sewer plant in						
Arbennie Pritchett WRF Upgrades	OCWS	unincorporated Fort Walton Beach	150,000	1,000,000	450,000	50,000	50,000	250,000
SCADA Replacements/ Upgrades		SCADA improvements and/or communication						
(Sewer)	OCWS	upgrades at wastewater sites	150,000	150,000	150,000	150,000	150,000	750,000

OKALOOSA COUNTY

CAPITAL IMPROVEMENT PROJECTS

COUNTY-WIDE

OCWS WASTEWATER PROJECTS

Name of Project	Funding Source	General Location & Description	FY2025	FY2026	FY2027	FY2028	FY2029	FY2030- FY2034
State/County Relocation Projects		sewer infrastructure relocations related						
(Sewer)	OCWS	to State & County roadway projects	100,000	100,000	100,000	100,000	100,000	500,000
(Sewer)	OCVV3	to state & county roadway projects	100,000	100,000	100,000	100,000	100,000	300,000
		rehabilitation to existing sewer system						
Sewer Collection - Rehab &		(cured-in-place pipe, manhole liners,						
Replacement	ocws	main replacement)	1,100,000	1,200,000	1,300,000	1,400,000	1,500,000	7,500,000
перисентен	00113	man replacement,	1,100,000	1,200,000	1,300,000	1,100,000	1,300,000	7,500,000
Sewer Collection - Upgrades &		small sewer system upgrades and						
Extensions	ocws	extensions	425,000	525,000	625,000	725,000	825,000	4,125,000
				323,333	0_0,000	. =5,666	0_0,000	.,==5,666
		proactive pump replacement at lift						
Ex-LS Pump Replacement	ocws	stations	150,000	150,000	150,000	150,000	150,000	750,000
·			,	,	,	,	,	,
		proactive panel replacement at lift						
Ex-LS Panel Replacement	ocws	stations	100,000	100,000	100,000	100,000	100,000	500,000
·				-	-			
Ex-LS Rehab & Replacement	OCWS	rehabilitate/replace aging lift stations	725,000	825,000	2,025,000	2,125,000	2,225,000	11,250,000
		add/replace stationary generators						
Ex-LS On-Site Generators	ocws	throughout wastewater collection	150,000	150,000	150,000	150,000	150,000	750,000
EX-LS OII-Site Generators	OCW3	system	130,000	150,000	150,000	150,000	150,000	750,000
		rehabilitation or replace aging lift station						
Eglin Parkway LS Rehab	OCWS	along Eglin Pkwy	1,400,000					
Lamiraikway La Nellau	OCVV3	along Egill r kwy	1,400,000					
West Sunset Lift Station		replace aging lift station on West Sunset						
Replacement	ocws	Blvd	1,000,000					
Replacement	0000	DIVU	1,000,000					

CAPITAL IMPROVEMENT PROJECTS

COUNTY-WIDE

OCWS WASTEWATER PROJECTS

Name of Project	Funding Source	General Location & Description	FY2025	FY2026	FY2027	FY2028	FY2029	FY2030- FY2034
	OCWS / SRF Loan							
	/ other outside							
Okaloosa Lane FM Upgrade	funding	upgrade force main along Okaloosa Lane	3,200,000					
		new lift station and force main for growth						
Sunset Lane Lift Station & Force		& development in Poquito Area (federal						
Main	OCWS	government property)	300,000					
Pocahontas Lift Station		replace aging lift station on Pocahontas						
Replacement	ocws	Dr	90,000	900,000				
	OCWS / SRF Loan							
Charles as Bassel M/DE	/ other outside	new sewer plant for growth &	27.546.240	10 000 000				
Shoal River Ranch WRF	funding	development in North Okaloosa	27,546,210	10,000,000				
		replace aging large-diameter force mains						
Bob Sikes Blvd & Green St FMs	OCWS	in unincorporated Fort Walton Beach	450,000			4,600,000	3,000,000	
Estimated ongoing capital needs								
sewer	OCWS	future needs					1,000,000	1,238625

CAPITAL IMPROVEMENT PROJECTS

OCPW Transportation	CPW Transportation											
Name of Project	Funding Source	General Location & Description	FY2025	FY2026	FY2027	FY2028	FY2029	FY2030-FY2034				
College Boulevard	½ cent Surtax and State	Multi-Use Path	2,700,000									
College Boulevard	½ cent Surtax	Roundabouts at Cedar and Palm			650,000	1,000,000		3,350,000				
College Boulevard	Unknown	Add lanes from SR 85 to Sr 285						18,000,000				
Highway 393	½ cent Surtax	Reconstruction			300,000	700,000	2,000,000					
Southwest Crestview Bypass	½ cent Surtax	New Road	1,272,009	1,269,641	1,270,884	1,270,448	1,269,943	7,600,000				
Dirt Road Improvements	½ cent Surtax	Various locations	2,000,000									
Ellis Road	½ cent Surtax	Improve surface	60,000	534,000								
John King Road	½ cent Surtax and State	Add lanes	2,800,000									
Millside Road	½ cent Surtax	Improve surface	7,600,000									
US 98 & Stahlman	½ cent Surtax	Intersection Improvements		3,000,000								
West Dodson Road	½ cent Surtax	Improve surface	53,000	471,000								
SR 85 between Live Oak Church Road and P.J. Adams Parkway	½ cent Surtax	Add Lanes	4,500,000									

CAPITAL IMPROVEMENT PROJECTS

OCPW Transportation								
Name of Project	Funding Source	General Location & Description	FY2025	FY2026	FY2027	FY2028	FY2029	FY2030-FY2034
Carmel & Beal	½ cent Surtax	Intersection Improvements		300,000	1,260,000			
Farmer's Market Driveway	½ cent Surtax	Improve driveway to Lewis Turner				100,000		
Forest Road	½ cent Surtax	Add a Multi-use Path			370,000			
Hill & Lovejoy	½ cent Surtax	Intersection improvements						
Paquito Road & Lewis Turner	½ cent Surtax	Intersection improvements			300,000			
Santa Rosa Boulevard	½ cent Surtax	Reconstruct Road				2,420,000		
Mirage & SR 85 Intersection	Gas tax	Intersection Improvement						4,000,000
Mar Walt Dr	Unknown	Reconstruct Road						10,000,000
West 98 Collector	½ cent Surtax, State	New Road	1,000,000					20,000,000
Old Bethel Road	Unknown	Add Lanes US 90 to Sioux Cir					1,000,000	25,000,000
Arena Road	Gas tax	Reconstruct Road P.J. Adams to US 90				3,000,000		
East 90 Collector	Unknown	New Road						20,000,000
US 98 @ Danny Wuerfell Way	Unknown	Intersection Improvement						17,000,000

CAPITAL IMPROVEMENT PROJECTS

OCPW STORMWATER								
Name of Project	Funding Source	General Location & Description	FY2025	FY2026	FY2027	FY2028	FY2029	FY2030-FY2034
Bayshore Area Stormwater	½ cent Surtax	Stormwater Improvement			200,000			
Beachview Drive Drainage	½ cent Surtax	Stormwater Improvement	856,000					
Echo Circle Area	½ cent Surtax	Stormwater Improvement					900,000	
Griffith Mill Area	½ cent Surtax	Stormwater Improvement	200,000					
Indian Lakes Area	½ cent Surtax	Stormwater Improvement			500,000			
Lancaster Area	½ cent Surtax	Stormwater Improvement	750,000					
Lloyd Street/ Mayflower Area	½ cent Surtax	Stormwater Improvement	3,100,000					
Mooney Road	½ cent Surtax	Stormwater Replacement				500,000		
Northridge Area	½ cent Surtax	Stormwater Improvement	2,500,000					
South Avenue	½ cent Surtax	Stormwater Improvement				2,000,000		
Willow Bend/ Green Acres Area	½ cent Surtax	Stormwater Improvement	\$4,000,000					

OKALOOSA COUNTY

CAPITAL IMPROVEMENT PROJECTS

OCPW STORMWATER								
Name of Project	Funding Source	General Location & Description	FY2025	FY2026	FY2027	FY2028	FY2029	FY2030-FY2034
Verb Street Area Drainage	Unknown	Stormwater Flood Protection						2,000,000
Gap Creek between Jonquil & Beal	Unknown	Stormwater Flood Protection						4,000,000
Baker Borrow Pit	Unknown	Stormwater Flood Protection						500,000
Valley Road @ Twin Creek Pond	Unknown	Stormwater Flood Protection						2,000,000
Cinco Bayou Outfalls & Hydrodynamic Separators	Restore Act SEP	Stormwater Water Quality						6,000,000
Hollywood Blvd pipe replacement	Unknown	Stormwater Replacement						10,000,000
Star Drive Pipe replacement		Stormwater Replacement						1,000,000
Parish Point Area Drainage		Stormwater Replacement						2,000,000
3rd Avenue from 7th St to intersection of 9th St & 4th Ave		Stormwater Replacement						500,000
Juniper Creek Subdivision		Stormwater Replacement						1,500,000
Sunset Blvd from Lang Rd to Cinco Bayou		Stormwater Flood Protection						3,000,000

TABLE 10 RESIDENTIAL DEVELOPMENT POTENTIAL

FLU Category	Acres (gross)	Allowable units per acre	Number of units	Potential Population
Low Density Residential	870	5 du per acre	3,045	8,222
Medium Density Residential	394	16 du per acre	4,413	11,915
High Density Residential	8	25 du per 1 acre	140	378
Suburban Residential	14	16 du per 1 acre	157	424
Mixed Use	99	25 du per acre	1,732	4,676
Commercial	66	25 du per acre	1,155	3,119
Industrial	34	25 du per acre	595	1,607
Total Residential	1,485	870 at 5 du per acre 408 at 16 du per acre 207 at 25 du per acre	3,045 4,570 <u>3,622</u> 11,237	8,222 12,339 <u>9,780</u> 30,341

Source: Okaloosa County Property Appraisers; Okaloosa County Growth Management GIS

5. Physical, Environmental, and Other Constraints to Development.

Physical and environmental constraints to development are shown on Maps 5 and 8.

32569 Capital Improvement Needs Assessment

1. Roadways

Transportation information has been provided in Section E of this document. US Highway 98 is the only roadways which have an adopted LOS within the planning area. Based on the Florida Department of Transportation (FDOT) 2023 Annual Average Daily Traffic (AADT) Report, US Highway 98 is operating at LOS C and is projected to be operating at LOS E in 2030.

Most of the local road and street network within the planning area is privately owned and maintained.

It should be noted that the Florida Department of Transportation has operation and maintenance responsibility for state roads while the County is responsible for county roads. Any needed improvements to state roads must be scheduled as part of the Transportation Planning Organization transportation planning process. In any event, the preceding traffic counts indicate that the roadway is operating well below its adopted LOS. Notwithstanding unforeseen circumstances, it appears as though no improvements will be required which involve capital expenditures through the 5-year feasibility timeframe or the 10-year planning period.

2. Potable Water Systems

Water service within the planning area is provided by Okaloosa County Water and Sewer. The design capacity of the system serving this area is 2.376 and is permitted under Main Service Area with no separate permit limits for this planning area. According to Okaloosa County Water and Sewer, the average demand on the system in 2025 will be 0.55 mgd, in 2030 will be 0.58 mgp, and in 2035 will be 0.61 mgp, which is well below the design capacity. Even so, since the county does not own or operate this system no capital expenditures are required to maintain potable water LOS standards.

3. Sanitary Sewer

Sanitary sewer service is also provided by Destin Water Users so no county capital expenditures will be required to maintain LOS standards.

4. Solid Waste

Okaloosa County maintains franchise agreement with Waste Management for household trash, recyclables, and yard waste at curbside disposal in the unincorporated areas of the County.

PLANNING AREA 32569

WEST OKALOOSA

5. Stormwater Management/Drainage

The adopted LOS for stormwater is specifically oriented toward new development that has occurred since 2000. That is to say since 2000 all residential and nonresidential development has been designed and constructed in accordance with the established stormwater LOS standard at the expense of the developer. With the adoption of the local ½ cent Surtax, the County now has a dedicated source of funding to implement stormwater improvement projects. In the 2022 Comprehensive Plan, the county has included thirteen (13) Okaloosa County Public Works stormwater improvement projects in the 5-year Capital Improvement Plan.

6. Parks and Recreation

The adopted LOS for parks and recreation is .06 acres of park per 1000 population. This LOS standard is applied to the unincorporated county as a whole not to any particular planning area. The University of Florida Bureau of Economic and Business Research (BEBR) estimates that the 2023 population in the unincorporated area is 219,260 persons. Based on the LOS standard this equates to a need for roughly 132 acres of parks. The County currently has an inventory of over 629 acres of park land or almost 5 times the acreage needed to maintain the LOS. As such, no capital expenditures are required.

7. Public Schools

Public schools within the planning area are as follows.

Florosa Elementary

Based on the preceding there is no need for capital expenditures to maintain LOS standards.

Findings and Conclusions

- No capital expenditures are required to achieve and maintain adopted LOS standards within the planning area.
- The planning area is largely built-out with only a small percentage of vacant land remaining.
- The County does not own, operate, or maintain many public facilities within the planning area.
- No significant planning effort should be required for this planning area except for transportation planning for US 98.
- The ½ cent Surtax is a dedicated funding source for Okaloosa County Public Works to include stormwater improvements in the 5-year Capital Improvement Plan.

PLANNING AREA 32541

WEST OKALOOSA

APPENDIX A

Property Appraisers Use Codes

USE CODE USE DESCRIPTION	USE CODE USE DESCRIPTION
--------------------------	--------------------------

000000 000009 000009 000060 000070 000080 000102 000106 000107 000108 000109 000110 000111 000117 000119 000120 000121 000128 000130 000131 000132 000133 000134 000134 000140 000148 000172 000210 000217 000220 000225 000230 000240 000250 000260	VACANT VACANT TOWNHOUSE LAND VACANT/COMMERCIAL/XFOB VACANT/SINGLE FAMILY RESIDENT/XFOB VACANT/INST/XFOB SINGLE FAMILY SINGLE FAMILY RESIDENT/MOBILE HOME SINGLE FAMILY RESIDENT/RETIREMENT SINGLE FAMILY RESIDENT/RETIREMENT SINGLE FAMILY RESIDENT/ADULT CONGREGATE LIVING FACILITY SINGLE FAMILY RESIDENT/TOWNHOUSE SINGLE FAMILY RESIDENT/TOWNHOUSE SINGLE FAMILY RESIDENT/TOWNHOUSE SINGLE FAMILY RESIDENT/STORE/SHOP SINGLE FAMILY RESIDENT/GOVERNMENT TOWNHOUSE LEASE SINGLE FAMILY RESIDENT/GOVERNMENT TOWNHOUSE LEASE SINGLE FAMILY RESIDENT/GOVERNMENT TOWNHOUSE LEASE SINGLE FAMILY RESIDENT/MOBILE HOME PARK SINGLE FAMILY RESIDENT BAYOU SINGLE FAMILY RESIDENT BAY FRONT SINGLE FAMILY RESIDENT CANAL SINGLE FAMILY RESIDENT CANAL SINGLE FAMILY RESIDENT CANAL SINGLE FAMILY RESIDENT LAKE SINGLE FAMILY RESIDENT LAKE SINGLE FAMILY RESIDENT CARE MOBILE HOME TRAILER PARK MOBILE HOME/OFFICE MOBILE HOME/SINGLE FAMILY RESIDENT LOT MOBILE HOME/SINGLE FAMILY RESIDENT WITR MOBILE HOME/SINGLE FAMILY RESIDENT WATER	000270 000280 000290 000300 000400 000407 000408 000409 000499 000500 000600 000700 000800 001100 001101 001102 001111 001126 001200 001300 001400 001500 001600 001600 001709 001710 001703 001703 001703 001800 001900 002000 002010 002100	MOBILE HOME/SINGLE FAMILY RESIDENT CANAL RH WATER REC. HOME MULTI-FAMILY CONDOMINIUM CONDO CONDO-TIMESHARE LTD CONDO-COM ELEMENT CONDO BOAT DOCKS COOPERATIVES RETIREMENT HOMES VOLUNTEER FIRE DEPT MULTI-FAMILY DO NOT USE/DOR VACANT COMMERCIAL STORES, 1 STORY STORE/SINGLE FAMILY RESIDENT STORE MOBILE HOME CONVENIENCE STORE STORE/FLEA MARKET CONVENIENCE STORE/GAS STORE/OFFICE/RESIDENT DEPARTMENT STORES SUPERMARKET REGIONAL SHOPPING COMMUNITY SHOPPING SHOPPING COMPLEX OFFICE BUILDINGS OFFICE COMPLEX COMMERCIAL CONDO OFFICE/MULTI FAMILY MULTI STORY OFFICE PROFESSIONAL BLDG TRANSIT TERMINALS AIRPARK RESTAURANTS/ARK
--	--	---	--

PLANNING AREA 32541

WEST OKALOOSA

USE CODE	USE DESCRIPTION	USE CODE	USE DESCRIPTION
002400	INSURANCE COMPANY	004700	MINERAL PROCESSING
002500	REPAIR SERVICE	004800	WAREHOUSE-STORAGE
002509	SERVICE SHOP COMPLEX	004801	WAREHOUSE/STORE/SINGLE FAMILY RESIDENT
002501	REPAIR SERVICE/SINGLE FAMILY RESIDENT	004809	WAREHOUSE COMPLEX
002502	REPAIR SERVICE/MOBILE HOME	004817	STORAGE/OFFICE
002503	BOAT REPAIR/MOBILE HOME	004849	BARN
002525	BEAUTY PARLOR/BARBER	004900	OPEN STORAGE
002600	SERVICE STATION	005000	IMPROVED AG
002628	SERVICE STATION/MOBILE HOME PARK	005001	IMPROVED AG-RESIDENT
002664	CAR WASH	005002	IMPROVED AG-MOBILE HOME
002700	VEHICLE SALE/REPAIR	005008	IMP AG/SINGLE FAMILY RESIDENT & DUPLEX
002702	VEHICLE SALE/REPAIR & MOBILE HOME	005010	IMP AG/COMMERCIAL
002728	VEHICLE SALE/REPAIR/MOBILE HOME PARK	005011	IMP AG/STORE
002800	PARKING LOT	005017	IMP AG/OFFICE
002801	PARKING/MOBILE HOME PARK &SINGLE FAMILY RESIDENT	005019	IMP AG/PROFESSIONAL
002802	PARKING/MOBILE HOME PARK	005020	IMP AG/BARN
002900	WHOLESALE OUTLET	005026	IMP AG/SER STATION
003000	FLORIST/GREENHOUSE	005028	IMP AG/MOBILE HOME/PARKING
003100	DRIVE-IN/OPEN STADIUM	005036	IMP AG/CAMPGROUND
003200	THEATER/AUDITORIUM	005048	IMP AG/WAREHOUSE
003300	NIGHTCLUB/BARS	005065	IMP AG/TRAIN TRACK
003311	NIGHT CLUB/FLEA MARKET	005067	IMP AG/POULTRY
003400	BOWLING ALLEY	005068	IMP AG/DAIRY
003435	GYM/FITNESS	005100	CROPLAND CLASS 1
003437	SKATING RINK	005200	CROPLAND CLASS 2
003440	DRIVING RANGE-GOLF	005300	CROPLAND CLASS 3
003500	TOURIST ATTRACTION	005400	TIMBERLAND 1
003600	CAMPS	005410	TIMBERLAND 1-NATURAL
003601	RV PARK/SINGLE FAMILY RESIDENT	005420	TIMBERLAND 1-PLANTED
003611	CAMPGROUND/STORE	005500	TIMBERLAND 2
003700	RACE TRACKS	005510	TIMBER 2 - NATURAL
003800	GOLF COURSES	005520	TIMBER 2 - PLANTED
003900	HOTELS AND MOTELS	005600	TIMBERLAND 3
003901	HOTELS/MOTEL/SINGLE FAMILY RESIDENT	005601	TIMBERLAND 3- RESIDENT
004000	VACANT INDUSTRIAL	005602	TIMBERLAND 3- MOBILE HOME
004100	LIGHT MANUFACTURE	005610	TIMBER 3 - NATURAL
004200	HEAVY MANUFACTURE	005620	TIMBER 3 - PLANTED
004300	LUMBER YARD	005700	TIMBERLAND 4
004400	PARKING PLANT/STOCK MARKET	005710	TIMBER 4 - NATURAL
004500	CANNERIES/BOTTLERS	005720	TIMBER 4 - PLANTED
004600	OTHER FOOD PROCESS	005800	TIMBERLAND 5

PLANNING AREA 32541

WEST OKALOOSA

USE CODE USE DESCRIPTION

005900 006000 006010 006100 006148 006200 006300 006400 006555 006600 006610 006620 006630 006640 006700 006800 006900 007101 007200 007101 007200 007300 007400 007500 007500 007600 007700 007700 007700 007720 007720 007720 007720 007720 007720 007720	TIMBERLAND UN-CLASS PASTURELAND 1 PASTURE/COMMERCIAL PASTURELAND 2 PASTURELAND 2 - WAREHOUSE PASTURELAND 3 PASTURELAND 4 PASTURELAND 5 PASTURELAND 6 AG LAND PECAN GROVES ORANGE GROVE GRAPEFRUIT GROVE SPEC GROVE MIXED GROVE POULTRY, BEES, FISH DAIRIES, FEEDLOTS ORNAMENTALS, MISCELLANEOUS VACANT INSTITUTIONAL CHURCHES CHURCH/SINGLE FAMILY RESIDENT PRIVATE SCHOOL/DAY CARE PRIVATE HOSPITALS HOMES FOR THE AGED NON-PROFIT SERVICE MORTUARY/CEMETERY CLUBS/LODGES/HALLS YACHT CLUB COUNTRY CLUB REST HOMES REST HOMES/SINGLE FAMILY RESIDENT CULTURAL GROUPS WATER MANAGEMENT/STATE MILITARY
008200	FOREST, PARKS, RECREATION
008260 008300	ZOO PUBLIC SCHOOLS
008400	COLLEGES
008500	HOSPITALS
008600	COUNTY
008700	STATE

USE CODE USE DESCRIPTION

008787	STATE PRISON
008800	FEDERAL
008900	MUNICIPAL
009000	LEASEHOLD INTEREST
009010	NO LAND INTEREST
009100	UTILITIES
009200	MINING
009300	SUB-SURFACE RIGHTS
009400	RIGHTS-OF-WAY
009401	HANGER/SINGLE FAMILY RESIDENT
009410	AIR STRIP/RUNWAY
009420	R/O/W DOT
009500	RIVERS AND LAKES
009600	WASTELAND/DUMPS
009700	MINERAL
009703	CONSERVATION PARCEL
009705	COMMON AREA
009710	LESS MINERAL
009800	CENTER ALLY ASSESSED
009900	NO AG ACREAGE
009920	RURAL 1 AC
009968	NO AG AC/DAIRY
009706	HOLDING POND
009960	AG CARRY OVER
009620	MARSH